

SANTA CLARA GENERAL PLAN UPDATE

Residents' Workshop April 29, 2025






INTRODUCTIONS

Welcome & Team Introductions- Jim McNulty, Director Background & Reflection- Councilmember Ben Shakespeare



O1. ACTIVITY 1: HOW DO YOU DEFINE COMMUNITY?



O OVERVIEWS & BRIEF PRESENTATIONS

O3. ACTIVITY 2: WHAT IS IMPORTANT IN THE COMMUNITY?

REPORT-OUTS

WRAP UP & NEXT STEPS

AGENDA




01.

ACTIVITY 1

How do you define community?



HOW DO YOU DEFINE COMMUNITY?



- Describe a moment(s) when you felt most connected to this community.
- Share your moment(s) with your group and identify patterns, themes, or values that are common. What is it that you valued in each of these moments?
- Identify qualities of the City that are missing, that should be restored, preserved, or created to build a strong community.
- Share the patterns, themes, and values with the larger group what do you, collectively, value about community?



02.

EXISTING CONDITIONS OVERVIEW

Demographics & Growth- Fred Turnier, Planning Outpost Infrastructure & Services- Travis Marden, J-U-B Engineers



VISION & THEMES

Vision & History- Mimi McKenna, Heritage Committee SWOT Themes- Valerie Claussen, Planning Outpost



SW0T ANALYSIS

and Resident Survey Themes



SURVEY THEMES

SERVING OTHERS

THE PEOPLE

COMMUNITY MINDEDNESS

- Small town feel, big city amenities
- Close to trails amenities
- Preserving natural views & nature
- Beautiful quaint historic

- Don't overdevelop
- Less congested compared
- Swiss days & traditions
- Natural beauty


- Safe
- Trees & character of main street
- Boutique bedroom community
- The weather

SURVEY OVERVIEW

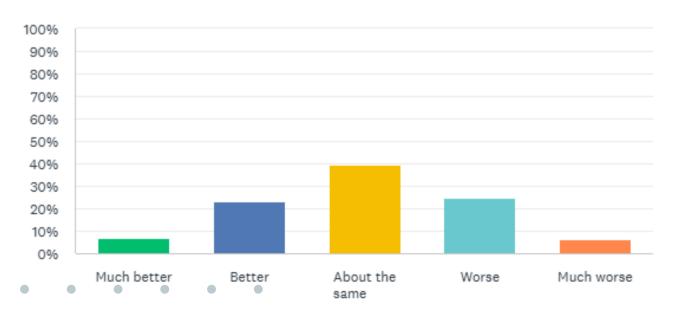




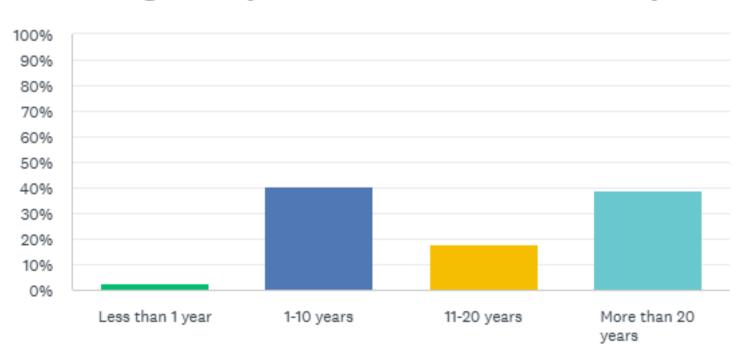




How does the quality of life in Santa Clara City today compare to ten years ago, or since you moved to the community if less than 10 years?



How long have you lived in Santa Clara City?



Combined SWOT from January 7, 2025 Kick-Off Meeting* and Resident Survey (Mar 3rd -Apr 7th)

STRENGTHS

Internal attributes and resources that support the community.




WEAKNESSES

Internal factors that might hinder the community's ability to achieve its objectives.

OPPORTUNITIES

External factors that the community can capitalize on or use to its advantage.



THREATS

External factors that could have negative impacts for the community.




STRENGTHS

- Character of neighborhoods
- Quality of Housing
- Trash removal, Stormwater, Water, Internet services
- Public Safety services
- Schools
- Connectivity and pedestrian sidewalks and facilities
- Conditions of the roadways
- Trails and greenways
- Community and neighborhood parks
- Environmental and proximity to open space
- Housing and Neighborhoods
- Historic Downtown

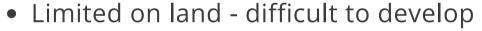
welcoming historic downtown Good people small town charm services want keep think bedroom community etc Main Street well Santa Clara natural beauty businesses open spaces hometown feel charm sense community St George now_{schools} neighbors parks beauty access still historic growth place growing friendly historical close great beautiful small OVE family red rocks nature much weather feel trees quaint Location small town speople views feel safe stores area live history amenities many housing diverse scenery safe small town feel community quiet city safetyquiet safe Character maintainedneed Everything good neighborhoods little mountainsclean peaceful nice community feel friendly people careeasy access big friendlinessalso downtown home Swiss Days lackatmosphere small town atmosphere used red mountains really cleanliness see proximity Santa Clara Drive love Santa Clara

- Small town
- Water own
- Staff
- People residents
- Location
- Relationship with neighbors
- Roads infrastructure
- Open space around
- Downtown
- Commercial retail
- Charming
- Stable financial





facilities^{townhomes} along Santa Clara anything Enforcement also Focus Lower utilities see walking trail Highway open space kids neighborhoods Limit transportation way St George controlmaintain s commercial want allowing use street go Santa Clara growth drivebusinesses walk district love apartments cost keep Stop areas Lower expensive things better city needpeople_{think} vehicles historic muchdowntown housingtraffic planning water homes shopping family vards historical public don t building community utilities cars lighting bike center activities roads Less park small made development town help sidewalks Santa Clara drive Stop building Utility costs take restaurants Please trucks vacation rental affordable housing keep small Slow Decrease single family homes high density housing



- Smaller population
- Limited commercial tax base
- Affordable housing
- Bedroom community
- Perceive (perception) expensive
- Limited financials
- Transportation connectivity to other areas
- Utility corridors (difficulty obtaining)
- Valley vs heights land use ideas
- Residents negative to change



WEAKNESSES

- Availability of affordable housing
- Value of the Cost of the homes
- Student Housing
- Health care and medical services
- Services for Senior Citizens
- Transit options
- Access to regional transportation
- Congestions and traffic flow
- Ability of the major roadways to handle traffic
- Access to water features
- Code Enforcement/Upkeep of residential property




OPPORTUNITIES

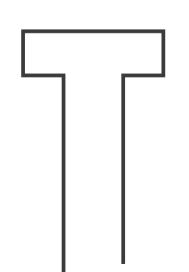
- Black Desert housing
- Public transit
 - Outside with St. George
 - Have money
 - Not many riders
- Working with federal government congressmen
- Washington county regional partnerships
- Annex south of city BLM land
- Housing opportunities
- Western Corridor
 - Single family home developments
 - Character of the Downtown, commercial and historical areas of town
 - Access to everyday goods
 - Retail, personal services, Restaurants, entertainment

housing options Affordable single family power rates Single family expensive Traffic flow preservation Affordable left Preserving Slow growth properties Maintaining Stop safety Keeping Lower Slow Reducing spaces Affordable housing development open space Historic power Parks Water city improving utility costs community Traffic growth building make Santa Clara Utilities cost housing controlElectric streets roads Restaurants Transportation homes single family homes Water conservation need infrastructure Bringing Electricity historical Controlling growth Santa Clara Drive

THREATS

- Flood
- Drought
- Geologic hazards
- Imported crime
- Vandalism
- Traffic
- Build out
- Commercial on city lines/boundaries
- Funding infrastructure
- Planned future maintenance
- Cost of energy
- Cemetery
- Local control mandates
- Form based code
- Large Apartment buildings
- Mix of availability of shopping options
- Opportunities for new commercial, office or employment development
- Opportunities for jobs and employment
- Mixed use, office business parks, manufacturing







03.

ACTIVITY 2

What is important in the Community?



WHAT IS IMPORTANT IN THE COMMUNITY?



- Review Vision and SWOT analysis. What are some positive implications (or what are you most excited about) regarding the realization of the Vision and SWOT analysis?
- What are some possible negative implications (or concerns) regarding the realization of the Vision and SWOT analysis?
- Share your thoughts with your group and identify common themes.
- Within the group, prioritize the top three positive and negative implications.



STRENGTHS

- Character of neighborhoods
- Quality of Housing
- Trash removal, Stormwater, Water, Internet services
- Public Safety services
- Schools
- Connectivity and pedestrian sidewalks and facilities
- Conditions of the roadways
- Trails and greenways
- Community and neighborhood parks
- Environmental and proximity to open space
- Housing and Neighborhoods
- Historic Downtown

OPPORTUNITIES

- Single family home developments
- Character of the Downtown, commercial and historical areas of town
- Access to everyday goods
- Retail, personal services, Restaurants, entertainment

- Small town
- Water own
- Staff
- People residents
- Location
- Relationship with neighbors
- Roads infrastructure
- Open space around
- Downtown
- Commercial retail
- Charming
- Stable financial

- Black Desert housing
- Public transit
 - Outside with St. George
 - Have money
 - Not many riders
- Working with federal government - congressmen
- Washington county regional partnerships
- Annex south of city BLM land
- Housing opportunities
- Western Corridor

WEAKNESSES

- Availability of affordable housing
- Value of the Cost of the homes
- Student Housing
- Health care and medical services
- Services for Senior Citizens
- Transit options
- Access to regional transportation
- Congestions and traffic flow
- Ability of the major roadways to handle traffic
- Access to water features
- Code Enforcement/Upkeep of residential property

- Limited on land difficult to develop
- Smaller population
- Limited commercial tax base
- Affordable housing
- Bedroom community
- Perceive (perception) expensive
- Limited financials
- Transportation connectivity to other areas
- Utility corridors (difficulty obtaining)
- Valley vs heights land use ideas

Imported crime

Vandalism

• Traffic

• Residents negative to change

THREATS

- Large Apartment buildings
- Mix of availability of shopping options
- Opportunities for new commercial, office or employment development
- Opportunities for jobs and employment
- Mixed use, office business parks, manufacturing

- Flood
- Drought
- Geologic hazards
- Build out
 Commercial on city
 lines/boundaries
- Funding infrastructure
- Planned future maintenance
- Cost of energy
- Cemetery
- Local control mandates
- Form based code



04.

REPORT OUTS



05.


WRAP UP

and Next Steps



UPDATED GENERAL PLAN

- Updated General Plan meeting current State Code requirements
 - Moderate Income Housing
 - Water Use & Preservation
 - Land Use
 - Transportation/Traffic
 - Parks & Trails
 - Economic Development



PUBLIC ENGAGEMENT

- Substantial Public Engagement Program
 - Survey
 - Open Houses
 - Stakeholder Meetings
 - Project Website
 - Public Hearings



WHATIS A GENERAL PLAN?

What is **not** a General Plan?



General Plan PURPOSE

- GUIDING DOCUMENT FOR LAND USE DECISIONS
- ESTABLISHES COMMUNITY
 & LAND USE POLICIES



- VISION, POLICIES AND GOALS SPECIFICALLY TAILORED TO THE CITY
- A DYNAMIC & LIVING DOCUMENT









NOT A GUARANTEE FOR A REZONING OR SPECIFIC BUSINESSES





SANTA CLARA GENERAL PLAN UPDATE

PUBLIC PARTICIPATION PLAN


Month	Date	Participation Element
January	1/7/2025	HC/PC/CC Joint Kick-Off Meeting
February	2/1/2025 thru 3/31/2025	Resident Insights Survey
April	4/29/2025	Values & Visions Open House In-Person Stakeholder Meetings
June	6/10/2025	Future Land Use Map & Priorities Open House HC/PC/CC Joint Work Session

I LIKE... I WISH...

Closing Activity




I LIKE... I WISH...



- What do you like most about Santa Clara?
- What do you wish for the future of Santa Clara as it relates to the General Plan?

Please leave your response card in the basket on the table.





THANKYOU

Project Email and Webpage: santaclara@planningoutpost.com <u>santaclara.planitusa.com</u>

